# SYSTEMATIC RATING OF ACCIDENT PRONE T – INTERSECTIONS ON NATIONAL HIGHWAYS

Arichandran Arulrasa

138302U

Thesis submitted as a partial fulfilment of the requirements for the Master of Engineering in Highway and Traffic Engineering

Department of Civil Engineering

University of Moratuwa Sri Lanka

December 2017

#### DECLARATION OF THE CANDIDATE AND SUPERVISOR

I declare that this is my own work and this dissertation does not incorporate without acknowledgement any material previously submitted for a Degree or Diploma in any other University or institute of higher learning and to the best of my knowledge and belief it does not contain any material previously published or written by another person except where the acknowledgement is made in the text.

Also, I hereby grant to University of Moratuwa the non-exclusive right to reproduce and distribute my dissertation, in whole or in part in print, electronic or other medium. I retain the right to use this content in whole or part in future works (such as articles or books).

Signature:

Date:

The above candidate has carried out research for the Masters Dissertation under my supervision.

Signature of the supervisor:

Date:

#### ACKNOWLEDGEMENT

This dissertation would have not been possible without the guidance and the assistance of several individuals who contributed, advised and encouraged me for the preparation and completion of this study.

In the first phase I would like to express my sincere gratitude to my supervisor Prof.W. K Mampearachchi, Professor of Civil Engineering, University of Moratuwa and also to Prof J. S.M. J. Bandara and Dr. H. R Pasindu, University of Moratuwa for their guidance and encouragement provided in the preparation and completion of this study.

Also I wish to express my sincere thanks to Dr. De Silva G. L. D. I., Course Coordinator, Department of Civil Engineering; University of Moratuwa for his kind assistance and guidance. In addition to that, I would like to express my sincere gratitude to all staff of the Department of Civil Engineering, who have recommended and approved extended period for the completion of this study and helped me in various other ways.

Further, I would like to thank Road Development Authority Planning Division Engineers and Highway Design Division Engineers, who provided innumerous information in support of this study.

Finally, I thank my wife, children and other family members for their enormous support and encouragement extended for the completion of this study.

#### ABSTRACT

Road Traffic accidents and the resulting deaths have now emerged as a major safety and public problem. In this study intersection geometry of roads were considered to rate accident prone T – Intersection locations in national highways.

The only source of accident data in Sri Lanka is available with the Traffic Police. Availability of accident data is vital for identifying accident prone locations in the traditional data analysis process. However, insufficient data for statistical analysis and changes to the geometry of the intersection with improvement are major drawback of analyzing the available data. In this study, a method is introduced to find and rate the accident prone T – Intersections with respect to road geometry without depending on traffic police accident data. The parameters of road geometry such as road width, vertical profile and type of movement and combination of these: are considered as main influence elements and identified vulnerable factors of each element. The lane width was classified as single lane, two lanes and multi-lane and approach road profile was divided into flat, medium and adverse. The turning movement types were classified into four types: M1, M2.M3 & M4 based on centre median configuration for traffic movement at the junction. Then the relative contribution of the elements to the accident prone T – Intersections were determined by using Analytical Hierarchy Process (AHP) with a rating system. The ratings of each element were suggested by experts of Roads and Traffic Engineering. Expert ratings were subjected to consistency testing and AHP determines the weightage of each element. It was found that road width is the most critical element of the road geometry and followed by vertical profile and turning movement type. The intersections that did not comply with the model were further studied and the causes for lower or higher number of accidents in those locations were identified.

Most vulnerable accident prone T-intersections had the combination of flat gradient of approach road, single lane width and open centre median in the major road of the intersection.

<b>TABLE OF</b>	CONTENTS
-----------------	----------

Declaration of the Candidate and Supervisori
Acknowledgementii
Abstractiii
Table of Contentsiv
List of Figuresvi
List of Tablesvii
List of Abbreviationsviii
List of Appendixix
1 Introduction
1.1 General
1.2 Problems and Research Objective
1.2.1 Problems Observed
1.2.2 Objective of the Study
1.2.3 Scope
2 Literature Review
2.1 Design Controls & Criteria
2.1.1 Design Speed
2.1.2 Width of Traffic Lanes and Shoulders
2.1.3 Sight Distance
2.1.4 Vertical Profile
2.1.5 Grades
2.2 Method of Analysis
3 Study Area14
3.1 General

4	Μ	lethod	ology and Data Collection15	
	4.1	Ove	erview	
	4.2	Dat	a Collection15	
	4.	.2.1	Traffic Accident Data16	
	4.	.2.2	Geometry Data	
5	D	ata Ar	nalysis and Discussion17	
	5.1	Roa	ad Width17	
	5.2	Ver	tical Profile17	
	5.3	Cer	ntre Median	
	5.4	Gra	phical Illustration of Police Data17	
	5.	.4.1	Road Width17	
	5.	.4.2	Vertical Profile	
	5.	.4.3	Type of Movements	
	5.	.4.4	Pedestrians involved accidents	
	5.	.4.5	Graphical Illustration of Expert Weightage	
	5.	.4.6	Calculations	
6	6 Conclusion and Recommendation			
R	efere	nce Li	st	
A	ppen	dices.		

## LIST OF FIGURES

Figure 3.1 : Map of the Study Area	
Figure 5.1 : Number of Accidents with Road Width	
Figure 5.2 : Number of Accidents with Profile	19
Figure 5.3 : Number of Accidents with Movement Type	
Figure 5.4 : Total Number of Accidents inclusive of Pedestrian accidents	
Figure 5.5 : Average Number of Accidents with Expert Weightage	
Figure 5.6 : T Intersection at Waidya Road [R1V1M2]	
Figure 5.7 : T Intersection at Attapattu Mawatha [R1V1M2]	
Figure 5.8 : T Intersection at Dudley Senanayake Mawatha [R1V2M3]	
Figure 5.9 : T Intersection at Dudley Senanayake Mawatha [R1V2M3]	
Figure 5.10: T Intersection at Sri Mahabodhi Road [R1V1M1]	
Figure 5.11: T Intersection at Malwatha Road [R1V1M1]	
Figure 5.12: Hierarchy Structure	
Figure 5.13: Global Priority	

## LIST OF TABLES

Table 2.1         : Relationship of the Design Speed Related With the Road Classification,
Terrain and the Design Volume
Table 2.2       : Minimum Width of Sealed Pavements of Undivided Roads
Table 2.3       : Maximum Gradient Based on Type of Terrain and Road Class
Table 2.4    : Critical Length of Grades
Table 2.5       : Preference Index - Relative Importance of Categories
Table 5.1    : Number of Accidents with Road Width
Table 5.2    : Number of Accidents with Profile    18
Table 5.3    : Number of Accidents with Movement Type    19
Table 5.4    : Total number of accidents and pedestrian accidents
Table5.5    : Average Number of Accidents with Expert Weightage
Table 5.6    : Combination of R1V1M4    23
Table 5.7    : Combination of R1V1M4
Table 5.8    : Combination of R1V1M3
Table 5.9 : Combination of R2V1M4    24
Table 5.10 : The Relative Weight Matrix- Expert 1
Table 5.11 : The Relative Weight Matrix- Expert 2
Table 5.12 : The Relative Weight Matrix- Expert 3
Table 5.13 : The Relative Weight Matrix- Expert 4
Table 5.14 : The Relative Weight Matrix- Expert 5
Table 5.15 : Weight of Each Element - Expert 1
Table 5.16 : Weight of Each Element - Expert 2    32
Table 5.17 : Weight of Each Element - Expert 3
Table 5.18 : Weight of Each Element - Expert 4
Table 5.19 : Weight of Each Element - Expert 5
Table 5.20 : Average Expert's Weights for Each Element
Table 5.21 : Average Expert's Weights for Each Factor

## LIST OF ABBREVIATIONS

- AHP Analytic Hierarchy Process
- PDO Property Damage Only
- F Flat
- R Rolling
- M Mountainous
- AADT Average Annual Daily Traffic
- RDA Road Development Authority
- CR Consistency Ratio
- RW Road Width
- VP Vertical Profile
- CM Centre Median
- TOM Type of Movement
- LHS Left Hand Side
- RHS Right Hand Side
- $\lambda_{max}$  Maximum Eigen value
- CI Consistency Index

## LIST OF APPENDIX

Appendix 1 : GIS Maps	40
Appendix 2 : Geometrical data of by roads and Number of accidents	42
Appendix 3 : Traffic Police Accident Reporting Form	47

## **1 INTRODUCTION**

#### 1.1 General

Road traffic accidents and accidents resulting in deaths have now emerged as one of the major safety and public problems in urban areas all over the world. The combination of rapid urbanization and motorization has made the problem even severe for the developing cities of Asia. Colombo, the capital of Sri Lanka is no exception. It demonstrates the burden and seriousness of the problem and emphasizes the need for strict and comprehensive measures to prevent the unwanted and unnecessary loss of lives. In urban areas, the traffic roadway system context is more complex where a mixed road user environment prevails and greater perceptual and cognitive demands are placed on the road users.

(Sabreena., et al,2014) The particular concerns are the urban intersection, particularly the T-intersections that are problematic locations and have been identified as among the most hazardous locations on roads, which account for a substantial portion of traffic accidents. The hazardous locations are the presence of signals, guide signs for street names, indication of upcoming turn lanes, conflict traffic and exclusive left and right turns.

The only source of accident data in Sri Lanka is available with the Traffic Police. Availability of accident data is vital in identifying accident prone locations in the traditional data analysis process. However, insufficient data for statistical analysis and changes to the geometry of the intersection with improvement is a major drawback of analyzing the available data. This study attempted to investigate the intersection accidents (especially T-intersections) occurring at one of the busiest and major highway of Colombo city in between William junction to Maliban junction. This approach could applicably offer decision making units for identifying accident prone T-intersections and their prioritization.

## 1.2 Problems and Research Objective

## 1.2.1 Problems Observed

These days' accidents are rapidly on the increase in Sri Lanka. Therefore; accident prone locations and/or stretches have to be identified. This might help agencies to take remedial action to resolve the problem.

## **1.2.2** Objective of the Study

The objectives of the research are to;

- Introduce systematic ratings of accident prone T-Intersections along National Highways by using Analytic Hierarchy Process (AHP) with the help of expertise in highway design, road safety and traffic management.
- Find out root causes of accidents and provide recommendations to resolve the problems.

## 1.2.3 Scope

A case study was carried out in the road section of A002 Road (Colombo – Galle – Hambantota - Wellawaya Road) from William junction to Maliban junction. During the study period, this section was not taken for any geometrical improvement. The main elements considered for this study were road width, vertical profile of approach road and type of movement. Also, this was compared with accident data, which was collected from Traffic Police. Further survey was conducted with Traffic Engineering experts to identify the accidents prone locations and provide systematic ratings to accidents prone locations by using Analytic Hierarchy Process (AHP).

## **2** LITERATURE REVIEW

An accident refers to an incident which occurs on public roads (not on private property or in a car park) where the driver or another person is involved and/or damage to property or to the driven vehicle had been caused. In fact, simple definition of an accident is a collision of one or more vehicles due to unexpected sequence of activities.

Intersection accidents occur due to failure in the traffic system which is the interaction of the characteristics of some basic elements such as road users, the vehicles and the roadway environment. In safety research on an international standpoint, many studies have shown that roadway intersections are critical sites that require more attention. (Chunjiao., et al, 2014) reported that 40% of motor vehicle accidents in US are at intersections or are deemed intersection related. During their study period, fatal crashes at traffic signal increased by 19% whereas the number of all other fatal crashes increased by 6%. They found that the main factor contributing to multiple – vehicle crashes at intersections, as well as those involving pedestrians, is non – compliance with traffic control devices, such as stop signs and traffic signals.

(Sayed., et al, 1999) indicated that more than 50% of the accidents occurring in urban corridors, accident frequency and severity remained relatively high despite the implementation of various geometric and traffic counter measures. In a study of urban intersection accidents in Riyadh, among the major causes for severe accidents, excess speed ranked first, followed by driving the wrong way and failing to yield. On the other hand, major cause for property damage alone (PDO) is accidents caused due to failing to yield, excessive speed and following too close.

(Sandra, 2013) developed APMs for Road segments and urban intersection with three or four legs and with or without traffic signal in Denmark. The estimated accident prediction models for road links were capable of describing more than 60% of the systematic variation while the models for junctions had lower values.

The significant variables found in the study were: speed limit, road width, number of exits per km, number of minor side roads per km, parking and land use. Based on the fatality analysis reporting system(FARS) and national automotive sampling system – general estimate system (NASS-GES) data 40% of the estimated (5,338,000) crashes during 2011 in the USA were intersection related. Of those intersection crashes, about 36% occurred at signalized intersection, furthermore signalized intersection also tends to experience more severe crashes. Injury crashes accounted for 33.2% of reported signalized intersection crashes, compared to 25.2% for non-signalized intersection crashes.

(Sandra, 2013) studied the pedestrian safety at intersections, considering different types of conflicts between road users. Four different ways for estimating hourly flows and right turning vehicles were explored. The author concluded left-turning vehicles caused higher risks for pedestrians than right-turning vehicles. At low vehicular flows right turns and semi protected left turns seemed to be equally safe for pedestrians. Risk increased with increasing vehicular flows and decreased with increasing pedestrian flows.

(Ward & George, 2005) In their studies, three most important perceived causes were: insufficient knowledge of traffic rules; dangerous parking and drug or alcohol consumption.

#### 2.1 Design Controls & Criteria

Design Controls are the constraints that are imposed on a practical design apart from its technical counterpart. It is very vital for the designer to have a deep understanding on all the characteristics of the road including traffic and economic constraints to come up with a design which is technically feasible and economically viable. Following are the main elements of highway geometrics.

- Gradients
- Horizontal Curves
- Vertical Curves
- Super elevations
- Cross fall

- Road width
- Sight Distance

The basic design controls and criteria, which govern the geometric features of the highway, are as follows;

- Topography
- Traffic Volume
- Speed
- Safety
- Economic consideration.
- Environmental consideration

## 2.1.1 Design Speed

Design speed is defined as: "a speed selected to establish specific minimum geometric design elements for a particular section of highway". These design elements include vertical and horizontal alignment, and sight distance. Other features such as widths of pavement and shoulders, horizontal clearances, etc., are generally not directly related to design speed.

The choice of design speed is influenced principally by the character of terrain, economic considerations, environmental factors, type and anticipated volume of traffic volume, functional classification of the highway, and whether the area is rural or urban. A highway in level or rolling terrain justifies a higher design speed than one in mountainous terrain. Scenic values are also a consideration in the selection of a design speed.

The road alignment shall be designed in a manner ensuring the standards of curvature, visibility, super elevation etc. provided for a Design Speed which shall be consistent with the anticipated vehicle speed on the road. A relatively straight alignment in a flat terrain will generate higher speeds than a more sinuous alignment located in a hilly terrain and thus incur lower speeds. This is common amongst dense land use constraints too. Therefore, there is always an inherent economic trade-off between the construction and environmental costs of alternative alignments of different Design Speeds.

Following are the 4 general conditions that a driver depends to select his speed.

- Physical characteristics of the highway
- Weather Condition
- Presence of other vehicles
- Speed limitations

Among the constraints that affect the design speed, following hold paramount importance;

- Type of road traffic
- Terrain type
- Environment

Table 2.1 shows the design speeds related to road classification, terrain and the design volume (Road Development Authority, 1998).

Table 2.1 : Relationship of the Design Speed Related With the Road Classification, Terrain and the Design Volume

Type of Road	Road Class	Terrain	Design Volume PCU/day	Deign Speed (k/mph)	
Type of Road	Road Class	Terram	Design Volume 1 CO/day	Rural	Urban
		F		50	40
$\mathbf{R}_5$	D,E	R	<300	40	40
		М	<500	30	30
		F		60	50
$R_4$	C,D	R	300-18,000	50	50
		М	500-18,000	40	40
		F		70	60
<b>R</b> <sub>3</sub>	A,B	R	18,000-25,000	60	60
		М		50	50
		F		80	70
$\mathbf{R}_2$	A,B	R	25,000-40,000	70	70
		М	25,000-40,000	60	60
$R_1$	А	F	40,000-72,000	80	70
K]	Λ	R	+0,000-72,000	70	60
R <sub>0</sub>	А	F	72,000-108,000	80	70

Source: Geometric Design Standards of Roads. Road Development Authority, 1998

#### 2.1.2 Width of Traffic Lanes and Shoulders

#### 2.1.2.1 General

Width of traffic lane influences the safety, comfort of driving and Level of Service of the road under concern. Vehicles are conveniently and freely driven in a broad width, with the increase of lane width. However, broader lane widths can result in congestion due to undisciplined driver behavior. The width of carriageway is determined in terms of the number of traffic lanes and width of a traffic lane. Number of lanes to be provided depends upon the present and future anticipated traffic volume. Shoulder is the portion traveled adjoining to the outer edge of the traffic lane. Wider shoulder will be provided for emergency stops for the vehicles.

#### 2.1.2.2 Factors Affecting the Lane Width

Following factors are taken into account when calculating the lane widths

• Traffic

The volume and composition of traffic are the major factors which determine the width of traffic lanes. Average Annual Daily Traffic (AADT) of the particular road and peak hour traffic volumes are required.

• Vehicle Dimension

Commercial vehicles in traffic stream also influence the lane width. Normal steering deviations as well as the tracking errors and pavement imperfections reduce the clearance between passing vehicles.

• Speed environment

Drivers have less control over the lateral position of a vehicle at high speed. Therefore: at higher Design Speeds, high width of traffic lane is required.

• Combination of speed and traffic volume

When both the speed and traffic volume are high, narrow lane width should be avoided.

#### 2.1.2.3 General Lane Width

The width of carriageway is determined in terms of the number of traffic lanes and width of a traffic lane. A traffic lane is defined as the width used for single line of traffic operation. The desirable lane width is taken as 3.7m. The absolute minimum lane width is 3.1m.

Table 2.2 shows the minimum width of sealed pavements of undivided roads

Design	Minimum carriageway width(m) for design traffic volumes				
Speed	(AADT)				
km/h	1-140	141-300	301-1100	1101-2200	Over 2200
40	3.7	5.6	6.2	-	-
50	3.7	5.6	6.2	6.8	7.4
60	3.7	6.2	6.8	6.8	7.4
70	3.7	6.2	6.8	6.8	7.4
80	3.7	6.2	6.8	7.4	7.4
90	3.7	6.2	6.8	7.4	7.4
100	3.7	6.8	6.8	7.4	7.4
110	3.7	6.8	7.4	7.4	7.4
120	3.7	6.8	7.4	7.4	7.4

Table 2.2 : Minimum Width of Sealed Pavements of Undivided Roads

#### 2.1.3 Sight Distance

#### 2.1.3.1 General

The necessity for a driver to see sufficiently far ahead to enable him assess developing situations and take appropriate action is obvious. The most common occasions that arises while driving are the following;

- To stop when approaching an obstacle
- Requiring a decision regarding overtaking

• Requiring an assessment of the course of action to be taken at an intersection Sight distance is the unobstructed distance of roadway ahead visible to the driver. There are multiple types of sight distances that include stopping sight distance, passing sight distance, decision sight distance, overtaking sight distance, intersection sight distance etc. It is critical that sight distance issues be properly developed and applied to projects. In this design, following sight distances was considered in detail;

- Stopping Sight Distance
- Overtaking Sight Distance
- Continuation Sight Distance

#### 2.1.3.2 Constants Used for Design of Sight Distance

The following values are used to calculating Sight Distances according to RDA standard;

• Total reaction time = 2.5 Seconds.

i.e. the time between the instant the hazard comes into view and the instant the vehicle begins to slow down after the breaks have been applied. Otherwise it is known as PIEV value.

P - Perception I - Intellect E - Emotion V - Volition

Driver eye height

•	Passenger Car	=1.05m
•	Commercial Vehicle	=1.80m

Object cut off height above road surface

•	Approaching vehicle	= 1.15m
•	Stationary object	= 0.2m
•	Vehicle tail height/Stop light	= 0.6m
•	Height of Head Light	= 0.75m
•	Upward Divergence Angle	= 1.00 deg
•	Vertical Clearance	= 5.2m

## 2.1.4 Vertical Profile

The longitudinal profile of a road consists of straight gradients and vertical curves. Vertical curves should be simple in application and should result in a design that is safe, comfortable in operation, pleasing in appearance and adequate enough for drainage. The function of a vertical curve not only limits smoothing the passage of a vehicle from one gradient to another but also increases the sight distance over crests at the junction of the gradients.

Vertical curves can be broadly categorized into two categories namely;

- Crest Vertical Curves
- Sag Vertical Curves

The following considerations are of prime importance in designing the vertical alignment of the road.

- Good correlation with the horizontal alignment.
- Provision of adequate sight distance.

Further, following general controls should also be kept in view in designing the vertical profile of a highway.

- The selected grade line shall be smooth with gradual changes, consistent to class of the road and terrain type.
- A broken-back grade line (two vertical curves in the same direction separated by short section of tangent grade) generally should be avoided.
- Hidden type of profile should be avoided as it is hazardous and aesthetically unpleasant.
- On long grades it may be preferable to place the steepest grade at the bottom and flatter the grade at shorter intervals of lighter grade instead of uniformly sustained grade.

## 2.1.5 Grades

Generally, grades should be as flat as possible consistent with economy and longitudinal drainage requirements. Flat grades permit all vehicles to operate at the same speed. Steeper grades produce variation in speeds between lighter vehicles and the heavier vehicles both in the uphill and downhill directions. This speed variation leads to higher relative speeds of vehicles producing the potential for higher rear-end and head-on vehicle accident rates. This speed variation also results in increased queuing and overtaking requirements which give rise to further safety problems particularly at higher traffic volumes. In addition, freight costs are increased due to the slow speed of heavy vehicles. The gradient of a line is its longitudinal slope and is expressed as the ratio of the difference in height of its two ends to the length between them. In other words, it can be described as a percentage of one vertical divided by the horizontal component.

#### 2.1.5.1 General Maximum Gradients

Maximum gradients vary with the class of road, speed and topography. On high speed roads, grades close to 3% provide a very satisfactory level of service. On roads with high design speeds, gradients up to 6% cause no real problems. Gradients over 10% bring problems of very slow climbing speeds and high downhill speeds for heavy vehicles. In such places climbing lanes should be provided.

When adopting maximum grades, side drains need to be considered in respect to the maximum velocity of flow for scour protection. Special lining of the drains may be required to limit damage to the drain and the environment.

Table 2.3 specifies the maximum gradient based on type of terrain and road class.

Class of Road	Α	В	С	D	Е
Terrain Type	FRM	FRM	FRM	FRM	FRM
Maximum Gradient	4 6 8	579	7 9 10	9 10 10	9 10 10

Table 2.3 : Maximum Gradient Based on Type of Terrain and Road Class

Source: Geometric Design Standards of Roads. Road Development Authority, 1998

#### 2.1.5.2 Minimum Gradients

Very flat grades may make it difficult to provide longitudinal drainage. Therefore, some longitudinal gradient is desirable for satisfactory drainage rather than flat gradient. As far as possible, these drainage requirements should not dictate the road grade; rather the drainage facility should be designed to accommodate the road grade. This may require greater recourse to sub-surface drains with closely spaced inlets, or other solutions to suit the circumstances.

In urban areas where pavements are kerbed, minimum gradient should not be flatter than 0.3%. In rural areas a minimum gradient of 0.5% should be maintained. If the

road gradient is flatter than 0.5%, then the drains must be graded separately from the road center line to obtain a minimum of 0.5% slope.

#### 2.1.5.3 Critical Length of Grades

The length of steep gradient should be limited in order to provide a satisfactory level of service of the road and it is known as Critical Length of gradients. Wherever possible it is necessary to avoid gradients that cause heavy vehicles to slow down to significantly low speed. On this basis, the critical lengths of upgrades when approached by level or nearly level section of roads are as given in Table 2.4.

Grade (%)	Critical Length (m)
3.0	480
4.0	330
5.0	250
6.0	200
7.0	170
8.0	150
9.0	140
10.0	135
12.0	120

Table 2.4 : Critical Length of Grades

Source: Geometric Design Standard of Roads – Road Development Authority-1998

#### 2.2 Method of Analysis

The Analytic Hierarchy Process (AHP) is used in this study. It is popular and widely used, in decision making and in a wide range of applications. (Saaty, 2014) describes case applications ranging from the choice of a school for his son, through to the planning of transportation systems for the Sudan.

The AHP calculations but its essence is to construct a matrix expressing the relative values of a set of attributes. For example, what is the relative importance to the management of this firm of the cost of equipment as opposed to its ease of operation? They are asked to choose whether cost is very much more important, rather more important, and as important, and so on down to the very much less important, than operability. Each of these judgments is assigned a number on a scale. (Saaty & Wong, 1983) adopted one common scale as shown in Table 2.5

Intensity of importance	Definition	Explanation				
1	Equal importance	Two factors contribute equally to the objective				
3	Somewhat more importance	Experience and judgment slightly favor one over the other				
5	Much more importance	Experience and judgment strongly favor one over the other				
7	Very much important	Experience and judgment strongly favor one over the other. Its importance is demonstrated in practice.				
9	Absolutely more important	The evidence favoring one over the other is of the highest possible validity.				
2,4,6,8	Intermediate values	When compromise is needed				

Table 2.5 : Preference Index - Relative Importance of Categories

A basic, but a very reasonable assumption is that if attribute A is absolutely more important than attribute B and is rated at 9, then B must be absolutely less important than A and is valued at 1/9. These par wise comparisons are carried out for all factors to be considered, usually not more than 7, and the matrix is completed. The matrix is of a very particular form which neatly supports the calculations which then ensue.

The next step is the calculation of a list of the relative weights, importance or value of the factors which are relevant to the problem in question (technically, this list is called eigenvector). The final stage is to calculate a consistency ratio (CR) to measure how consistent the judgments have been relative to large samples of purely random judgments are untrustworthy because they are too close for comfort to randomness and the exercise is valueless or must be repeated. It is easy to make a minimum number of judgments after which the rest can be calculated to enforce a perhaps unrealistically perfect consistency.

## **3 STUDY AREA**

#### 3.1 General

The Colombo – Galle – Hambantota - Wellawaya Road (A002) is one of the major arterials roads of the Colombo city. It stretches westward to Wellawaya and act as a prime transport corridor, which links between half of the country to the capital. There is a constant heavy flow of traffic on this corridor throughout the year. It also generates quite a large number of pedestrian traffic due to the mixed land use pattern alongside the arterial road, besides congestion, travel delay and other operational problems. Traffic accidents have become a recurring event on this arterial.

A total of fifty-seven un-signalized intersections with varying geometric characteristics were selected for this study purpose. These all; fall between William junction to Maliban junction as shown in figure 3.1 below.



Figure 3.1 : Map of the Study Area

## 4 METHODOLOGY AND DATA COLLECTION

#### 4.1 Overview

Several researchers used different method to analyze the T-intersections as per the literature review. In this study, accident data collected from Traffic Police was converted as Excel file and it is filtered to get relevant information. Then accident keys and X-Y coordinates were extracted and converted to shape file. This is used to locate the accident locations by using GIS software as shown in Appendix - 01. Numbers of accidents for each year were counted by using GIS maps against the particular locations and then geometrical data of each location were collected through field study as shown in Appendix - 02.

Next step, the lane width was classified as single lane, two lanes, multi-lane and approach road profile was divided into flat, medium and adverse. The turning movement types were classified into four types: M1, M2, M3 and M4 based on centre median configuration for traffic movement at the junction. After that the relative contribution of the elements to the accident prone T – intersections were determined by using Analytical Hierarchy Process (AHP) with a rating system.

The ratings of each element were scored by experts of highways and traffic engineering. Experts' ratings were subjected to consistency testing and AHP determines the weightage of each element.

Finally, each location was categorized according to the combination and compared with expert weightage and average of accidents (Numbers of accidents divided by number of locations in a same scenario). Verifications were conducted from the field study and remedial measures were found.

#### 4.2 Data Collection

The data required for this study were traffic accident data and road geometry data. Traffic accident data was collected from Sri Lanka Traffic Police through University of Moratuwa. The road geometry data was collected by field study as well as from relevant authority.

#### 4.2.1 Traffic Accident Data

Road traffic accident data for the period from 2009 to 2014 was collected from Traffic Police. This contains the following: types of accidents; accident locations with coordinates, time of accidents, weather condition, and road condition etc. Traffic Police accident collection data sheet is annexed in Appendix - 03. Filtered T – intersection accidents were located on the map by using GIS software.

#### 4.2.2 Geometry Data

The intersection geometry data was collected through field study and from relevant authority. This consists of road width, vertical profile, movement type, and road condition etc.

The concern of the road safety, road width, vertical profile and movement type are more critical parameters than others in road geometry. The visibility is not considered as critical factor in this study because all intersections consist of enough visibility except three intersections. The limited time, availability of the data and to reduce complexity in analysis and interpretation the critical parameter was considered as main influence factor to this study. In addition, road width, vertical profile of by road, movement type and traffic accident data have also been taken in to account.

## **5 DATA ANALYSIS AND DISCUSSION**

The data was analyzed based on expert judgment, field study and Traffic Police data. The road geometry of by roads was classified as road width (RW), vertical profile (VP) and turning movement (M1, M2, and M 3 & M4).

#### 5.1 Road Width

The road width of by roads were classified as single lane (0 to < 6.0 m), two lanes (6.0m  $\le$  to < 9.0m) and multi-lane ( $\ge 9.0$  m) as per Geometric Design Standards of Roads published by RDA on 1998.

#### 5.2 Vertical Profile

Vertical profile of approach road is calculated as a ratio of "rise over run" in which rise is the vertical distance and run is the horizontal distance. Vertical profile mainly dominates climbing to main road whilst maintaining the gear of the vehicle. Too steep vertical profile usually makes difficulties for heavy trucks and low power cars to ascend in top gear. Vertical profile of approach road is classified as flat, median and adverse.

#### 5.3 Centre Median

The centre median is classified as M1, M2, M3, & M4 per main road profile where a by road merges with main road. The M1 is closed raised centre median, M2 is open raised centre median, M3 is closed marked centre median and M4 is open marked centre median.

#### 5.4 Graphical Illustration of Police Data

The collected data from Traffic Police were filtered and tabulated according to considered parameters of this study, as follows.

#### 5.4.1 Road Width

The accident data collected from Traffic Police, Sri Lanka is filtered to get the number of accidents as shown in Table 5.1 and these data illustrated in Figure 5.1. Figure shows that single lane has more chances for accidents compared with two lanes and multi-lane. We have observed very limited number of two lane and multi-lane roads in the study area.

Road Width Range(m)	No.of Lanes	Total	% Of Accidents
Single Lane	48	231	88
Two Lane	7	25	9
Multi-Lane	2	8	3
	57	264	

Table 5.1 : Number of Accidents with Road Width

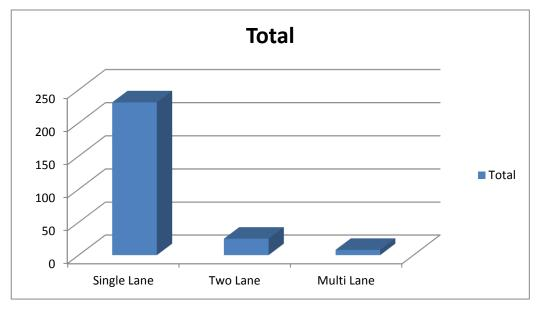


Figure 5.1 : Number of Accidents with Road Width

## 5.4.2 Vertical Profile

As per the accident data collected from traffic police, Sri Lanka and filtered to get the accidents as shown in Table 5.2 and these data illustrated in Figure 5.2. It indicated Flat profile of by road has more chances for accidents compared to adverse profile and medium profile.

Type of Profile	Total	% of Accidents
Adverse	50	19
Medium	28	11
Flat	186	70
	264	

Table 5.2 : Number of Accidents with Profile

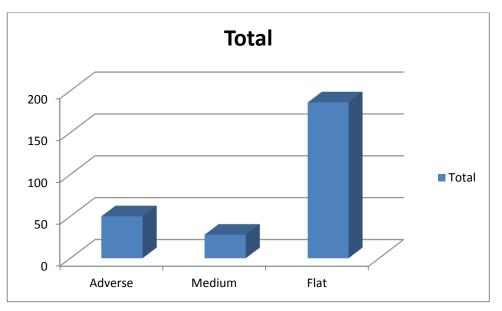


Figure 5.2 : Number of Accidents with Profile

## 5.4.3 Type of Movements

As per the accident data collected from Traffic Police, Sri Lanka and filtered to get the accidents as shown in Table 5.3 and these data illustrated in Figure 5.3. It indicated that M4 type movement has more chances for accidents when compared to M1, M2 & M3.

Table 5.3 : Number of Accidents with Movement Type

Type Of		
Movements	Total	% Of Accidents
M1	39	15
M2	26	10
M3	75	28
M4	124	47
	264	

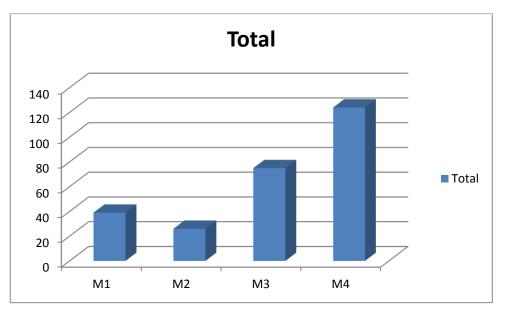


Figure 5.3 :Number of Accidents with Movement Type

## 5.4.4 Pedestrians involved accidents

In T-intersections, about 21% of the accidents are occurred involving with pedestrians. This is a considerably high. Therefore, it has to be taken into account in order to prevent or reduce it. The number of accidents and pedestrians' accidents is shown in Table 5.4 and are illustrated in Figure 5.4.

Table 5.4 : Total number of accidents and pedestrian accidents

Year	Total No of Accidents	Number of Accidents with Pedestrians	% of Accidents with Pedestrians
2010	56	21	38
2011	44	21	48
2012	100	7	7
2013	64	7	11
Total	264	56	21

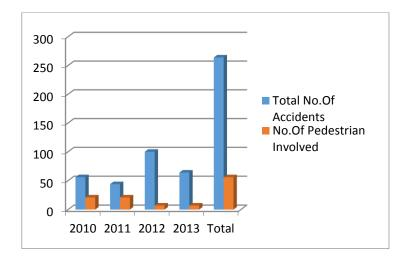


Figure 5.4 : Total Number of Accidents inclusive of Pedestrian accidents

## 5.4.5 Graphical Illustration of Expert Weightage

The combination of road width, vertical profile of by road and type of movement is tabulated with expert weightage and the average number of accidents as shown in Table 5.5. The expert weightage and average number of accidents are correlated as shown in Figure 5.5. All the locations are correlated with expert weightage except three locations.

Combination	Expert Weightage	Number of Accidents
R1V1M4	39.37	17
R1V3M4	18.35	10
R1V1M3	14.67	7
R2V1M4	13.83	6
R1V1M2	7.64	11
R1V3M3	6.84	5
R1V2M4	6.54	0
R2V3M4	6.45	NO LOCATION
R3V1M4	5.83	5
R2V1M3	5.16	NO LOCATION
R1V1M1	3.58	6
R1V3M2	3.56	NO LOCATION
R1V2M3	2.44	10
R2V2M4	2.3	5
R1V3M1	1.67	3
R3V2M2	0.19	3

Table 5.5: Average Number of Accidents with Expert Weightage

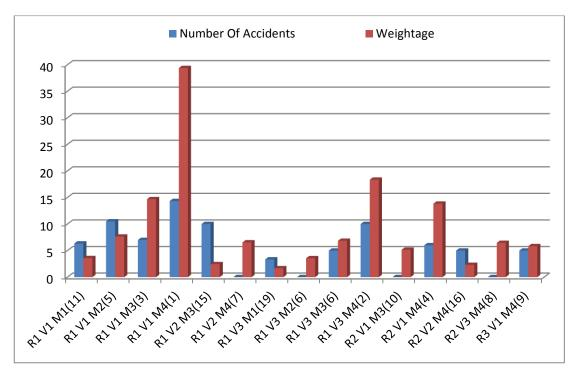


Figure 5.5: Average Number of Accidents with Expert Weightage

From the above Fig 5.5., most accidents prone locations were identified and those locations are mentioned in the Tables 5.6 - 5.9 chronologically.

Road Name	LHS/RHS	Lane Width	Vertical Profile	Type of Movement	Number of Accidents
SRI GUNARATHNA ROAD	LHS	3.1	FLAT	M4	16
DAKSHINARAMA ROAD	LHS	3.5	FLAT	M4	17
PIRIVENA ROAD	LHS	5.8	FLAT	M4	15
PARK ROAD	LHS	3.8	FLAT	M4	25
CHAKKINDHARAMA ROAD	LHS	3.8	FLAT	M4	13

Table 5.7: Combination of R1V1M4

Road	LHS/RHS	Lane	Vertical	Type of	Number of
Name		Width	Profile	Movement	Accidents
COLLEGE AVENUE	RHS	5.3	ADVERSE	M4	10

## Table 5.8: Combination of R1V1M3

Road Name	LHS/RHS	Lane Width	Vertical Profile	Type of Movement	Number of Accidents
SRI SUMANARAMA ROAD	LHS	4.8	FLAT	M3	5
WIJAYA ROAD	LHS	4.2	FLAT	M3	4
D J WIJESIRIWARDANA MAWATHA	LHS	3.7	FLAT	М3	15
SRI DHARMABALA MAWATHA	RHS	5.6	FLAT	M3	6
OLD QUARRY ROAD	RHS	5.2	FLAT	M3	5

Table 5.9: Combination of R2V1M4

Road Name	LHS/RHS	Lane Width	Vertical Profile	Type of Movement	Number of Accidents
WATARAPPALA ROAD	LHS	6.0	FLAT	M4	3
HENA ROAD	LHS	7.5	FLAT	M4	10
SRI DHARMARAMA ROAD	LHS	7.2	FLAT	M4	3
ST RITA'S ROAD	RHS	6.4	FLAT	M4	4

From the Table 5.5, there are three locations identified as exceptional and are verified and analyzed at site.



Figure 5.6: T Intersection at Waidya Road [R1V1M2]



Figure 5.7: T Intersection at Attapattu Mawatha [R1V1M2]

As shown in Figures 5.5 - 5.6 utility posts obstruct the right of way, pedestrians crossing at the entry of the by- road, obstruction in walkway; leading to pedestrians walking on the road and unauthorized roadside parking all obstruct the right of way.

Because of above reasons accidents are on the increase. These additional issues contravene expert opinion.



Figure 5.8: T Intersection at Dudley Senanayake Mawatha [R1V2M3]



Figure 5.9: T Intersection at Dudley Senanayake Mawatha [R1V2M3] As shown in above Figures 5.7 -5.8, petrol station beside the by road, trees planted in the by- road and the presence of utility posts obstruct the by-road. These might cause an increase in the number of accidents at this intersection.



Figure 5.10: T Intersection at Sri Mahabodhi Road [R1V1M1]



Figure 5.11:T Intersection at Malwatha Road [R1V1M1]

As shown in above figure 5.10 - 5.11, parking near the entry to the by - road, petrol station besides the by- road, utility posts and pedestrians crossing at the entry to the by road cause more accidents.

#### 5.4.6 Calculations

The Figure 5.11 illustrates about this research. Six criteria were analyses with the concern of three main elements of road width, vertical profile and movement type.

Each element consists of different factors that influence the characteristics of the element. Road width consists of different factors as single lane, two lanes and multilane; vertical profile consists of different factors as flat, medium and adverse; and Movement type consists of different factors as M1, M2, M3 & M4.

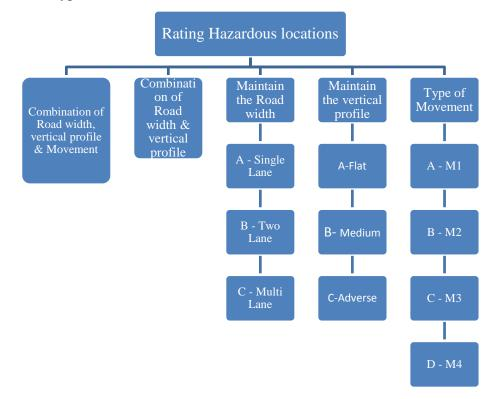


Figure 5.12: Hierarchy Structure

As per scores given by experts through the survey sheet were used for developing par wise comparison of matrix for each criterion.

	RW,TOM & V	RW & V	RW & TOM	TOM & V	Road Width	Vertical Profile	Type of Movement
``	1	5	6	7	9	7	9
RW & V	1/5	1	3	4	3	7	5
RW & TOM	1/6	1/3	1	3	2	8	3
TOM & V	1/7	1/4	1/3	1	5	2	3
Road Width	1/9	1/3	1/2	1/5	1	3	7
Vertical Profile	1/7	1/7	1/8	1/2	1/3	1	5
Type Of Movement	1/9	1/5	1/3	1/3	1/7	1/5	1

 Table 5.10: The Relative Weight Matrix- Expert 1

Table 5.11: The Relative Weight Matrix- Expert 2

	RW,TOM & V	RW & V	RW & TOM	TOM & V	Road Width	Vertical Profile	Type Of Movement
RW,TOM & V	1	3	5	4	7	9	6
RW & V	1/3	1	5	4	6	7	6
RW & TOM	1/5	1/5	1	4	4	3	2
TOM & V	1/4	1/4	1/4	1	5	4	6
Road Width	1/7	1/9	1/4	1/5	1	3	5
Vertical Profile	1/9	1/7	1/3	1/4	1/3	1	4
Type Of Movement	1/6	1/6	1/2	1/6	1/5	1/4	1

	RW,TOM & V	RW & V	RW & TOM	TOM & V	Road Width	Vertical Profile	Type Of Movement
RW,TOM & V	1	3	4	5	9	8	7
RW & V	1/3	1	3	5	6	7	8
RW & TOM	1/4	1/3	1	3	4	7	9
TOM & V	1/5	1/5	1/3	1	3	5	7
Road Width	1/9	1/6	1/4	1/3	1	5	7
Vertical Profile	1/8	1/7	1/7	1/5	1/5	1	5
Type Of Movement	1/7	1/8	1/9	1/7	1/7	1/5	1

Table 5.12: The Relative Weight Matrix- Expert 3

Table 5.13: The Relative Weight Matrix- Expert 4

	RW,TOM & V	RW & V	RW & TOM	TOM & V	Road Width	Vertical Profile	Type Of Movement
RW,TOM & V	1	3	4	6	9	7	8
RW & V	1/3	1	5	4	5	7	9
RW & TOM	1/4	1/5	1	4	5	6	4
TOM & V	1/6	1/4	0.25	1	6	5	3
Road Width	1/9	1/5	0.2	1/6	1	4	2
Vertical Profile	1/7	1/7	1/6	1/5	1/4	1	3
Type Of Movement	1/8	1/9	1/4	1/3	1/2	1/3	1

	RW,TOM & V	RW & V	RW & TOM	TOM & V	Road Width	Vertical Profile	Type Of Movement
RW,TOM & V	1	5	3	4	6	8	7
RW & V	1/5	1	4	2	5	4	6
RW & TOM	1/3	1/4	1	5	3	4	3
TOM & V	1/4	1/2	1/5	1	4	6	3
Road Width	1/6	1/5	1/3	1/4	1	3	2
Vertical Profile	1/8	1/4	1/4	1/6	1/3	1	5
Type Of Movement	1/7	1/6	1/3	1/3	1/2	1/5	1

Table 5.14 : The Relative Weight Matrix- Expert 5

Then the resulting matrices of each expert were normalized and average values in each row were utilized to get the corresponding rate as shown in Tables 5.14 - 5.18.

Table 5.15:Weight of Each Element - Expert 1

	RW,TOM & V	RW & V	RW & TOM	TOM & V	Road Width	Vertical Profile	Type of Movement	Total	w
RW,TOM & V	0.533	0.689	0.531	0.437	0.440	0.248	0.273	3.151	0.450
RW & V	0.107	0.138	0.266	0.249	0.147	0.248	0.152	1.306	0.187
RW & TOM	0.089	0.046	0.089	0.187	0.098	0.284	0.091	0.883	0.126
TOM & V	0.076	0.034	0.030	0.062	0.244	0.071	0.091	0.609	0.087
Road Width	0.059	0.046	0.044	0.012	0.049	0.106	0.212	0.529	0.076
Vertical Profile	0.076	0.020	0.011	0.031	0.016	0.035	0.152	0.341	0.049
Type of Movement	0.059	0.028	0.030	0.021	0.007	0.007	0.030	0.182	0.026

$\lambda_{max}$	=	7.5	CR	=	CI/RI
CI	=	$(\lambda_{max} - n)/(n-1)$		=	0.083/1.32
	=	(7.5 - 7)/(7-1)		=	0.062879
	=	0.083		<	10%

Table 5.16:Weight of Each Element - Expert 2

	RW,TOM & V	RW & V	RW & TOM	TOM & V	Road Width	Vertical Profile	Type Of Movement	Total	M
RW,TOM & V	0.454	0.616	0.405	0.294	0.297	0.330	0.200	2.597	0.371
RW & V	0.151	0.205	0.405	0.294	0.255	0.257	0.200	1.768	0.253
RW & TOM	0.091	0.041	0.081	0.294	0.170	0.110	0.067	0.853	0.122
TOM & V	0.113	0.051	0.020	0.073	0.212	0.147	0.200	0.818	0.117
Road Width	0.065	0.023	0.020	0.015	0.042	0.110	0.167	0.442	0.063
Vertical Profile	0.050	0.029	0.027	0.018	0.014	0.037	0.133	0.309	0.044
Type Of Movement	0.076	0.034	0.041	0.012	0.008	0.009	0.033	0.214	0.031

$\lambda_{max}$	=	7.2	CR	=	CI/RI
CI	=	$(\lambda_{max} - n)/(n-1)$		=	0.12/1.32
	=	(7.2 - 7)/(7-1)		=	0.090909
	=	0.12		<	10%

	RW,TOM & V	RW & V	RW & TOM	TOM & V	Road Width	Vertical Profile	Type of Movement	Total	w
RW,TOM & V	0.462	0.604	0.453	0.341	0.386	0.241	0.159	2.645	0.378
RW & V	0.154	0.201	0.339	0.341	0.257	0.211	0.182	1.685	0.241
RW & TOM	0.116	0.067	0.113	0.204	0.171	0.211	0.205	1.087	0.155
TOM & V	0.092	0.040	0.038	0.068	0.129	0.151	0.159	0.677	0.097
Road Width	0.051	0.034	0.028	0.023	0.043	0.151	0.159	0.488	0.07
Vertical Profile	0.058	0.029	0.016	0.014	0.009	0.030	0.114	0.269	0.038
Type Of Movement	0.066	0.025	0.013	0.010	0.006	0.006	0.023	0.148	0.021

Table 5.17 : Weight of Each Element - Expert 3

$$\begin{array}{rcl} \lambda_{max} &=& 7.392 \\ CI &=& (\lambda_{max} - n)/(n-1) \\ &=& (7.392 - 7)/(7-1) \\ &=& 0.065 \end{array}$$

$$CR = CI/RI$$
$$= 0.065/1.32$$

< 10%

	RW,TOM & V	RW & V	RW & TOM	TOM & V	Road Width	Vertical Profile	Type of Movement	Total	M
RW,TOM & V	0.470	0.612	0.368	0.382	0.336	0.231	0.267	2.666	0.381
RW & V	0.157	0.204	0.460	0.255	0.187	0.231	0.300	1.793	0.256
RW & TOM	0.117	0.041	0.092	0.255	0.187	0.198	0.133	1.023	0.146
TOM & V	0.078	0.051	0.023	0.064	0.224	0.165	0.100	0.705	0.101
Road Width	0.052	0.041	0.018	0.011	0.037	0.132	0.067	0.358	0.051
Vertical Profile	0.067	0.029	0.015	0.013	0.009	0.033	0.100	0.267	0.038
Type Of Movement	0.059	0.023	0.023	0.021	0.019	0.011	0.033	0.189	0.027

Table 5.18 : Weight of Each Element - Expert 4

$$\lambda_{max} = 7.466$$

$$CI = (\lambda_{max} - n)/(n-1)$$

$$= (7.466 - 7)/(7-1)$$

$$= 0.078$$

$$= 0.078/1.32$$

- = 0.059091
- < 10%

	RW,TOM & V	RW & V	RW & TOM	TOM & V	Road Width	Vertical Profile	Type Of Movement	Total	W
RW,TOM & V	0.451	0.679	0.329	0.314	0.303	0.305	0.259	2.640	0.377
RW & V	0.090	0.136	0.439	0.157	0.252	0.153	0.222	1.449	0.207
RW & TOM	0.150	0.034	0.110	0.392	0.151	0.153	0.111	1.101	0.157
TOM & V	0.113	0.068	0.022	0.078	0.202	0.229	0.111	0.823	0.118
Road Width	0.075	0.027	0.037	0.020	0.050	0.115	0.074	0.397	0.057
Vertical Profile	0.056	0.034	0.027	0.013	0.017	0.038	0.185	0.371	0.053
Type Of Movement	0.064	0.023	0.037	0.026	0.025	0.008	0.037	0.220	0.031

Table 5.19 : Weight of Each Element - Expert 5

$\lambda_{max}$	=	7.016	CR	=	CI/RI
CI	=	$(\lambda_{max} - n)/(n-1)$		=	0.002/1.32
	=	(7.016 - 7)/(7-1)		=	0.001515
	=	0.002		<	10%

While checking Consistency Ratio (CR) all five CR values were less than 10%. Since these CR values were in an acceptable range; the average weights for each element were considered. Similarly, the average weights were calculated for each factors as shown in Table 5.19.

Element	Combination of Road width, Movement Type & Vertical	Combination of Road width, & Movement Type	Combination of Road width & Vertical	Combination of Movement Type & Vertical	Road width	Movement Type	Vertical Profile
Weight	0.39	0.23	0.14	0.104	0.063	0.044	0.027

Table 5.20 : Average Expert's Weights for Each Element

Finally, the global weights were calculated according to the results, the hazardous T – Intersection were ranked along the A 002 road. Figure 5.12 illustrates the global priority of the research. Refer to Figure 5.11 for A, B, C & D.

Table 5.21 : Average Expert's Weights for Each Factor

	Road Width	Vertical Profile	Movement Type
Element			
Factor			
A (Refer Figure 5.11)	4.26	3.27	0.16
B (Refer Figure 5.11)	1.46	0.8	0.34
C (Refer Figure 5.11)	0.61	0.37	0.53
D (Refer Figure 5.11)			1.57

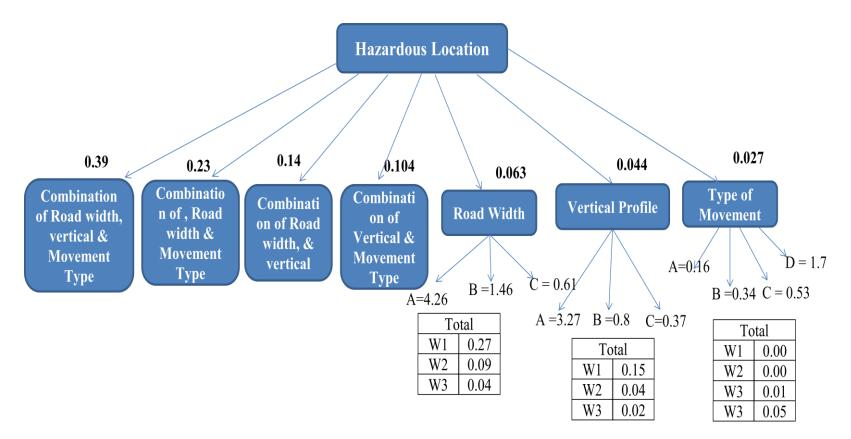


Figure 5.13:Global Priority

### **6** CONCLUSION AND RECOMMENDATION

Most vulnerable accident prone T-intersections had the combination of flat gradient of approach road, single lane width and open centre median on the major road of the intersection.

Following recommendations are made to reduce the accidents in T intersections.

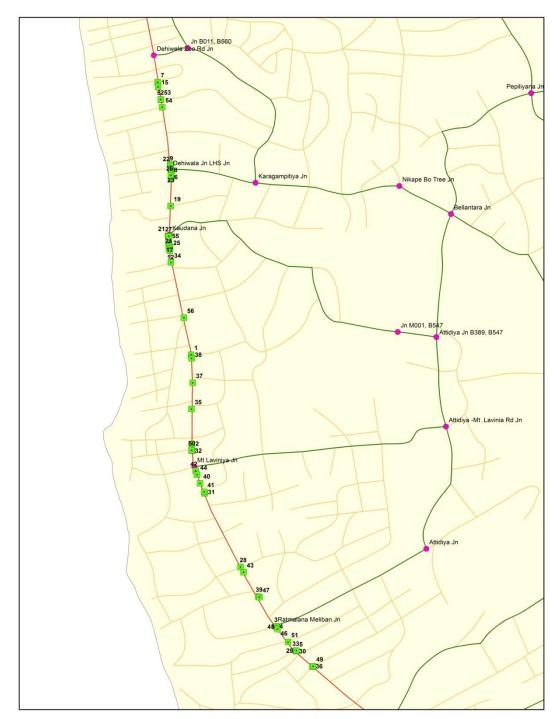
- Avoid combination of single lane, Flat profile (By- road merging to main road) and open centre medians (Marked by paint) in T intersection roads.
- Maintain at least two lanes at the approach road to T- intersection.
- Provide raised centre median at the main road in front of T-intersection or if it is unavoidable circumstances, allow for raised center median with openings at the main road.
- Stop unauthorized parking at the approach road to T-Intersection.
- ► Avoid placing utility post and tree plantings at the approach road to T intersections.
- Provide raised pedestrian crossings at the approach road to T-intersections.
- Provide proper signs and markings at T- intersections.

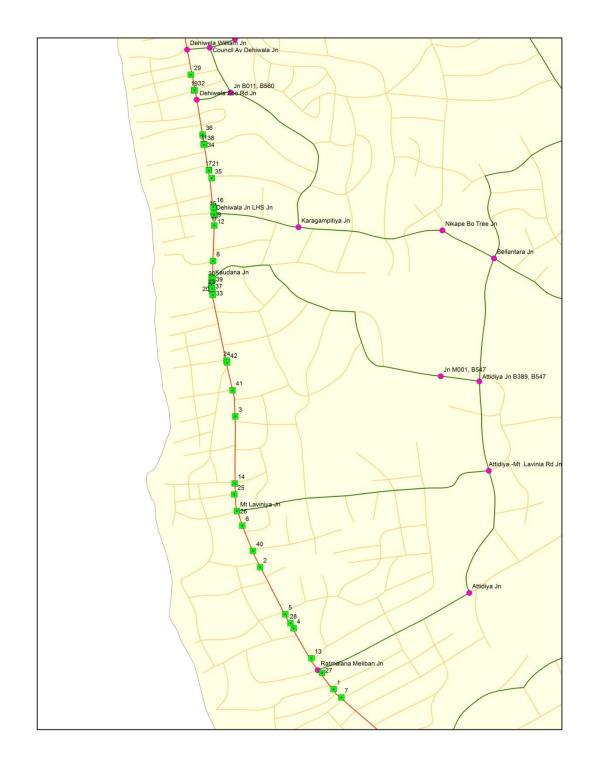
#### **REFERENCE LIST**

- 1. Chunjiao, D., Stephan, H. R., David, B. C., Xuemei, Z., & Zhuanglin, M. (2014). *Examining signalized intersection crash frequency using multivariate zero- inflated poisson regression*. PR China.
- 2. Saaty, T., and Wong, M. (1983). Projective average family size in rural India by the analytic. *Journal of Mathematical Sociology*, 181-209.
- 3. Sabreena, A., Md, D. A., and Md, A. R. (2014). Analysis of Accident Patterns at Selected Intersections of an Urban Arterial. 1-12. Dhaka, Bangladesh.
- 4. Sandra, V. G. (2013, February 28). The influence of the infrastructure charateristics in urban road accidents occurence. *Accident Analysis and Prevention*. Portugal.
- 5. Ward, V., and George, Y. (2005, August 24). Perception of road accident causes. *Accident Analysis and Prevention*. Brussels, Belgium.
- 6. *Geometric Design Standards of Roads.*, (1998). Sri Lanka: Road Development Authority.
- 7. Gazette, G.O.(1987, March 2013). Government Notification. *Gazette 444/18*. Colombo, Western, Sri Lanka.
- 8. Saaty, R.W. (2014). Analytic Hierarchy Process-What it is and How it is used. *Journal of Mathematical Sociology*, *Vol* 9.4922 Ellsworth Avenue, Pittsburg, PA 15213, U.S.A: Great Britain. Retrieved 2014.
- Robin, H., Iain R, L., Simon , K., Clive E, S., Jamie, P., and Ross, B. (2007, September 11). The influence of road curvature on fatal crashes in New Zealand. *Accident Analysis & Prevention*. London, UK.
- 10. Fred L, M., and Chadra R, B. (2014). Analytic methods in accident research; Methodological frontier and future directions, Austin, USA.
- 11. Chih, W. P., Kevin P, H., and Wafaa, S. (2009). A mixed logit analysis of motorists right of way violation in motorcycle accidents at priority T-junctions. *Accidents Analysis and Prevention*. Scotland, United Kingdom.
- 12. Venkataraman, S., Fred, M., and Woodrow, B. (1994, October 29). Effect of roadway geometrics and environmental factors on rural freeway accident frequencies.
- 13. Sayed, T., Abdelwahab, W., and Nepomuceno, J. (1999). Prevalence and characteristics of red light running crashes in the United States1999Accident Analysis and Prevention, Washington, USA.

## APPENDICES

Appendix 1 : GIS Maps





Item No	By Road Name	LHS/ RHS	Number of Accidents	Road Width	No.of Lanes	Vertical Gradient	Visibility	Type of Control	Type of Movements	Road Pavement Type	Pavement Condition	Road Marking
1	Anagarika Dharmapala Mawatha	LHS	2	8	2	FLAT	OK	NO	M2	Asphalt	GOOD	NO
2	Millenium Mawatha	LHS	0	4.2		FLAT	ОК	NO	M1	Asphalt	GOOD	NO
3	Attapattu Mawatha	LHS	4	5.5		FLAT	ОК	NO	M2	Asphalt	GOOD	NO
4	Sri Maha Bodhi Mawatha	LHS	7	3.8		FLAT	OK	NO	M1	Asphalt	GOOD	NO
5	Waidya Road	LHS	17	4		FLAT	ОК	NO	M2	Asphalt	GOOD	NO
6	Malwatha Road	LHS	5	4.6		FLAT	ОК	NO	M1	Asphalt	GOOD	NO
7	Sri Subodarma Rajamaha Mawatha	LHS	7	3.4		FLAT	OK	NO	M1	Asphalt	GOOD	NO
8	Kawdana Road	LHS	0	7.4		FLAT	ОК	NO	M2	Asphalt	GOOD	NO
9	Mihindu Mawatha	LHS	0	4.2		ADVERS E	OK	NO	M3	Asphalt	GOOD	NO
10	Terrance Avenue	LHS	0	4.2		ADVERS E	OK	NO	M3	Asphalt	GOOD	NO
11	St Anthony's Mawatha	LHS	0	3.4		ADVERS E	OK	NO	M3	Asphalt	GOOD	NO

Appendix 2 : Geometrical data of by roads and Number of accidents

Item No	By Road Name	LHS/ RHS	Number of Accidents	Road Width	No.of Lanes	Vertical Gradient	Visibility	Type of Control	Type of Movements	Road Pavement Type	Pavement Condition	Road Marking
12	St Sylvester Road	LHS	2	3.4		ADVERS E	ОК	NO	М3	Asphalt	GOOD	NO
13	Pieris Road	LHS	0	5.2		ADVERS E	OK	NO	M3	Asphalt	GOOD	NO
14	Sri Sumanarama Road	LHS	5	4.8		FLAT	ОК	NO	M3	Asphalt	GOOD	NO
15	Wijaya Road	LHS	4	4.2		FLAT	ОК	NO	М3	Asphalt	GOOD	NO
16	Watarappola Road	LHS	3	6		FLAT	ОК	NO	M4	Asphalt	GOOD	NO
17	Sri Gunarathna Road	LHS	16	3.1		FLAT	ОК	NO	M4	Asphalt	GOOD	NO
18	Dakshinarama Road	LHS	17	3.5		FLAT	OK	NO	M4	Asphalt	GOOD	NO
19	D J Wijesiriwardana Mawatha	LHS	15	3.7		FLAT	ОК	NO	М3	Asphalt	GOOD	NO
20	Hena Road	LHS	10	7.5		FLAT	ОК	NO	M4	Asphalt	GOOD	NO
21	Pirivena Road	LHS	15	5.8		FLAT	ОК	NO	M4	Asphalt	GOOD	NO
22	Park Road	LHS	25	3.8		FLAT	ОК	NO	M4	Asphalt	GOOD	NO
23	Chakkindharama Road	LHS	13	3.8		FLAT	ОК	NO	M4	Asphalt	GOOD	NO

Item No	By Road Name	LHS/ RHS	Number of Accidents	Road Width	No.of Lanes	Vertical Gradient	Visibility	Type of Control	Type of Movements	Road Pavement Type	Pavement Condition	Road Marking
24	Sri Dharmarama Road	LHS	3	7.2		FLAT	ОК	NO	M4	Asphalt	GOOD	NO
25	Frazer Avenue	RHS	3	10	2	MEDIUM	ОК	NO	M2	Asphalt	GOOD	NO
26	Rathnakara Place	RHS	0	5.2		MEDIUM	ОК	NO	M1	Asphalt	GOOD	NO
27	Initium Road	RHS	0	5		ADVERS E	ОК	NO	M1	Asphalt	GOOD	NO
28	Albert Place	RHS	0	4.4		ADVERS E	ОК	NO	M1	Asphalt	GOOD	NO
29	Campell Places	RHS	0	3.4		ADVERS E	ОК	NO	M1	Asphalt	GOOD	NO
30	2nd Lane	RHS	0	4.7		ADVERS E	ОК	NO	M2	Asphalt	GOOD	NO
31	Peters Lane	RHS	0	4.2		ADVERS E	ОК	NO	M1	Asphalt	GOOD	NO
32	Muhandiram Lane	RHS	0	2.7		MEDIUM	ОК	NO	M1	Asphalt	GOOD	NO
33	Vanderwart Place	RHS	0	4		ADVERS E	ОК	NO	M1	Asphalt	GOOD	NO
34	De Alwis Place	RHS	0	5		ADVERS E	ОК	NO	M1	Asphalt	GOOD	NO
35	Annie Mawatha	RHS	2	4.1		ADVERS E	ОК	NO	M1	Asphalt	GOOD	NO

Item No	By Road Name	LHS/ RHS	Number of Accidents	Road Width	No.of Lanes	Vertical Gradient	Visibility	Type of Control	Type of Movements	Road Pavement Type	Pavement Condition	Road Marking
36	Fairline Road	RHS	4	4.4		ADVERS E	ОК	NO	M1	Asphalt	GOOD	NO
37	Rodrigo Lane	RHS	3	2.3		ADVERS E	POOR	NO	M1	Asphalt	GOOD	NO
38	Gregory Road	RHS	3	3.8		ADVERS E	POOR	NO	M1	Asphalt	GOOD	NO
39	Ediriweera Avenue	RHS	4	3.2		ADVERS E	ОК	NO	M1	Asphalt	GOOD	NO
40	Aponsu Mawatha	RHS	4	5		ADVERS E	OK	NO	M1	Asphalt	GOOD	NO
41	Auburn Side	RHS	9	5.2		ADVERS E	ОК	NO	M3	Asphalt	GOOD	NO
42	Dudley Senanayake Mawatha	RHS	17	5.2		MEDIUM	OK	NO	М3	Asphalt	GOOD	NO
43	Sri Dharmapala Mawatha	RHS	6	5.6		FLAT	ОК	NO	М3	Asphalt	GOOD	NO
44	Sri Pala Road	RHS	0	4.4		FLAT	ОК	NO	М3	Asphalt	GOOD	NO
45	Beach Road	RHS	0	3.5		FLAT	ОК	NO	М3	Asphalt	GOOD	NO
46	Solomon Peiris Mawatha	RHS	1	4.4		ADVERS E	ОК	NO	M3	Asphalt	GOOD	NO
47	College Avenue	RHS	10	5.3		ADVERS E	POOR	NO	M4	Asphalt	GOOD	NO

Item No	By Road Name	LHS/ RHS	Number of Accidents	Road Width	No.of Lanes	Vertical Gradient	Visibility	Type of Control	Type of Movements	Road Pavement Type	Pavement Condition	Road Marking
48	Cross Road	RHS	0	4.2		ADVERS E	ОК	NO	M4	Asphalt	GOOD	NO
49	Station Road	RHS	5	9	2	FLAT	ОК	NO	M4	Asphalt	GOOD	NO
50	Old Quarry Road	RHS	5	5.2		FLAT	ОК	NO	M3	Asphalt	GOOD	NO
51	Samudrasanna Road	RHS	8	5		ADVERS E	ОК	NO	M3	Asphalt	GOOD	NO
52	Fernando Mawatha	RHS	3	3.9		MEDIUM	OK	NO	М3	Asphalt	GOOD	NO
53	St Mary's Road	RHS	0	5.2		FLAT	OK	NO	М3	Asphalt	GOOD	NO
54	St Rita's Road	RHS	2	6.4		FLAT	ОК	NO	M4	Asphalt	GOOD	NO
55	William Place	RHS	0	5		ADVERS E	OK	NO	M3	Asphalt	GOOD	NO
56	De Silva Place	RHS	0	3.8		MEDIUM	ОК	NO	M4	Asphalt	GOOD	NO
57	Sri Dharmarama Road	RHS	5	6.4		MEDIUM	OK	NO	M4	Asphalt	GOOD	NO

මාර්ග අනතුරු Road Acci	dent Report	ෆොලිස් ස්ථානයක් අංකය (Station)	අනුකුමක අංකය AR-number	etto Year CCD	
	and the second	The second secon	).	Pol	
A1 cmාට්ඨාශ නම සහ අං (Division)	no.	A17 තිරස් බන්ඩාංකය (East co-ordinate		A25 පදිකයකුට අනතුරක් (Type of location pedestrian/s is/a	when
A2 පොලිස් ස්ථානයේ න් (Station)	Franker 20, 200 (1997) 2017 (1997) 10270	A18 සිරස් බන්ඩාංකය	the second second	1 පදික මාරුව මත	1 On pedestrian
CONTRACTOR OF A DESCRIPTION OF A	standard provide an exception of the standard standard standard standard standard standard standard standard st	(North co-ordinat		2 800 50 8009 ega · ·	crossing
A3 දිනය දවස (Date) Day	මාසය වසර Month Year			මාරුවක් ඇත	2 Pedestrian crossing
		A19 ගැටිමේ ස්වභාවය		3 මටට 50 ක් ඇතුලත පදික	within 50 metres
		(Collision type)		මාරුවක් නැත 4 මීටට 50 ක් ඇතුලත මගි	3 Pedestrian crossin beyond 50 metres
A4 අනතුර සිදුවූ වේලාව	The second s	බාහිර සටහන බලන්න Se	e separate Appendix	- පාලමක් අග් මගී උමං 🚬 -	4 Pedestrian over-
(Time of acciden	t) Hour Minute	A20 රදවන ගැවීමක් සි		මාට්ගයක් ඇත	pass bridge or under
		(Any second collisi	ion occurrence)	5 පදික වේදිකාවෙන් පිටහදී ගැටීම	pass tunnel within 50 metres
A5 අනතුර හඳුනා ගැනිමේ		1 වෙනත් වාහනයක ගැටීම	1 With other vehicle		5 Hit outside sidewa
(Unique ID numb		2 පදිකයෙකු හා ගැවීම	2 With Pedestrian	7 පදික වේදිකාවක් නොමැති	6 Hit on sidewalk
	නුකුම්ක අංකය වසර	3 සවිවි ඇති වස්තුවක් හා	3 With Fixed object	තානකදී ගැවීම 9 රචනත්	7 Hit on road without sidewalk
Division Station Ar	Rno. Year	. ගැටීම	9 Others	0 දැනගන්නට නැත / අදාල	9 Other
		9 වෙනත් 0 අදාල නැත	0 Not Applicable	නැත	0 Not known / NA
A6 අනතුරේ ස්වභාවය		- 400 mil		A26 රථ ගමනාගමන පාල	ത്രാ
(Class of accide	nt)	A21 පාර මතුපිට ස්වභා	D03	(Traffic control)	
1 මාරක	1 Fatal	(Road surface o		1 පොලිසිය	1 Police
2 බරපතල තුවාල	2 Grievous	1 වගල් "	1 Dry	- 2 රථවාහත සංඥ එළි 3 තැවැත්වීමේ සංඥාව / .	2 Traffic lights 3 Stop sign/marking
3 යුලු තුවාල 4 අලාහභාති පමණි	3 Non grievous 4 Damage only	2 ගතත් .	2 Wet	തല്യാന	4 Give way sign/
A7 1 නාගටක/ 2 ගාමය	A Damage only	3 වතුර සහිත	3 Flooded with water	4 ඉඩ දිරම් සංඥාව / සළකුණු	marking
(1 Urban/ 2 Rura		4 ලිස්සන සුළු මතුපිටක්	4 Slippery surface	5 පාලනය පාසල් ඊය නියාමකයින්	5 Controlled by traffic
A8 වැඩකරන දිනයක් / ඒ	And a support of the	( මඩ, පෙල්, අපදවුප, පොල ) 0 වෙතත්ත	(mud, oil, garbage, leaves)	6 පාලනයක් නැත	warden 6 No control
(Workday / Holid		9 වෙනත්දා. 0 දැනගන්නට නැත	9 Others	9 වෙනත්	9 Other *
1 සාමානප වැඩ කරන දිනයක්	1 Normal working day	Canada ala	0 Not known	0 දැනගන්නට නැත / අදාල	0 Not-known / NA
2 සහි අන්ත දිනයක් 💠 👘	2 Normal Weekend	A22 කාලගුණය (Weat	ner)	ara	and the second sec
3 රජයේ නිවාඩු දිනයක්	3 Public holiday	4		A27 අනතුර වූ ස්ථානයේ	
4 උත්සව දිනයක් 5 යන්ද විමසීම් දින /මැයි දින	4 Festive day 5 Election day or 1st	1 පැහැදිලි 2 වළාකුළු සහිත	1 Clear	පුවරු (Posted speed li	
- and come for tom for	of May	3 වැඩි යහිත	2 Cloudy 3 Rain	1 සංඥ පුවරු සම කර ඇත	1 Yes
AD mead amm		4 ඝත මිදුම / මිදුම	4 Fog/Mist	2 සංඥ පුවරු සව කර නැත	2 No
A9 සතියේ දිනය (Day of week)	영국 영국 영국 대통령	9 රචනත්	9 Others	A28 සැහැල්ලු වාහන සඳහා	ගැසට් කරන ලද, වේග
1 900)	1 Sunday	0 දැන්ගන්නට නැත්	0 Not known	සීමාව(Gazetted speed lin	nit for
2 සඳප	2 Monday	A23 ආලෝකය පැවති හ	ත්වය (Light	light vehicles ) kmph	
3 අගගරාවාදා 4 විසාහා	3 Tuesday	condition)		A29 බර වාහන සඳහා ගැසයි	කරන
4 බදාදා 5 බුගේපතින්දා	4 Wednesday 5 Thursday	1 දිවා කාලග	1 Daylight	ලද රවිග සීමාව (Gazette	d speed limit for
6 සිතුරාදා	6 Friday	2 රාතියකි,වීටී ආලෝකමත්	2 Night, no street	heavy vehicles) kmph	
7 ගෙනගුරාදා	7 Saturday	ක්ර නැත 3 සැඳ අඳුර/ හිමිදිටිය	lighting	A30 පොලිසිය විසින් ගන් කි	ගමාර්ග
A10 මාර්ග අංකය		4 රාතියකි.එට අනුමත්ව	3 Dusk,dawn 4 Night,improper	(Action taken by	
		ආරමාකමත කර ඇත	street lighting	1 නඩ පවරා ඇත	1 Prosecution
(Road number)		5 රාතියකි,ව්ථ හොඳින්	5 Night, good street	2 නඩු පවරා නැත	initiated
(Road number)	තම	Congrantico canços	o ragingood street		2 No Prosecution
(Road number)		ආාලාකමත් ක්ර ඇත	lighting	3 දෙපාර්ශවයම සමාදාන වි	
(Road number) A11 මාර්තයේ හෝ වට්යෝ		ආාලාකමත් කිර ඇත 0 දැනගත්තුව නැත		ඇත	3 Parties settled
(Road number) A11 මාර්ගයය හෝ වටියය Road / Street nar	ne.	ආයමකමත් කිර ඇත 0 දැනතේතට නැත A24 ස්ථානයේ ස්වභාවය	0 Not known	ඇත 4 වරදකරු නොදනී	
(Road number) A11 මාරගයේ හෝ වචියය Road / Street nar A12 ආසන්නම,අවම කිම් අ	ne කුව	ආාලාකමත් කිර ඇත 0 දැනගත්තුව නැත	lighting 0 Not known	ඇත	3 Parties settled 4 Offender unknown
(Road number) A11 මාරගයේ හෝ එවියය Road / Street nar A12 ආසන්තම,අවම කිම් ( (Nearest, Iower I	ne. എത്ത am post)	ආලෝකමත් කිර ඇත 0 දානතන්තව නැත A24 ස්වානයේ ස්වභාවය (Type of location 1 මටර 10 ක් ඇතුලත	lighting 0 Not known 1) 1 Stretch of road,	ඇත 4 වරදකරු කොදනි 0 දැනගන්තට නැත /අඳාල නැත	3 Parties settled 4 Offender unknown 0 Not known / NA
(Road number) A11 මාරගයේ හෝ වවියය Road / Street nar A12 ආසන්තම,අවම කි.ම (Nearest, lower I M13 ආසන්තම,අවම කීම ක	ne. කාලව (m post) ඉතා ඇති දරු මතා තලන	ආලෝකමත් කිර ඇත 0 දැනතන්තුව නැත A24 ස්වානයේ ස්වභාවය (Type of location 1 මටර 10 ක් ඇතුලත මංසන්ධියක් නොමැත	lighting 0 Not known	ඇත 4 වරදකරු නොදනි 0 දැනගන්නට නැත /අඳාල	3 Parties settled 4 Offender unknown 0 Not known / NA
(Road number) A11 මාරතයේ යන් එවියය Road / Street nar A12 ආසන්තම.අවම කිම ( (Nearest, Iower I	ne. augo (m post) දහ අති දා තො මෙන arest, lower	ආලෝකමත් කිර ඇත 0 දානනේනට නැත A24 ස්ථානයත් ස්වභාවන (Type of location 1 මටර IQ ක් ඇතුලය මංසන්ධියක් දානාවන 2 තහරමංසන්ධිය	lighting 0 Not known 1) 1 Stretch of road, no junction within 10 metres	ඇත 4 වරදකරු කොදනි 0 දැනගන්තට නැත /අඳාල නැත	3 Parties settled 4 Offender unknown 0 Not known / NA
(Road number) A11 මාර්තයේ යෝ විවියය Road / Street nar A12 ආසන්නම.අවම කිම් ක (Nearest, lower I A13 ආසන්තම.අවම කීම ක (Distance from ne km post in metres	ne. augo (m post) දහ අති දා තො මෙන arest, lower	ආලෝකමත් කර ඇත 0 දැනනෙන්තුව නැත A24 ශ්වානරෙශ් ශ්විතාවග (Type of location 1 මටට 10 ක් අදහුලග ගැනතිධාක් නොමැත 2 තකරමංගන්ධිය 3 T- ඇත් මංගන්ඩිය	lighting 0 Not known	ඇත 4 පරිදකරු නොදනී 0 දැනතේනව නැත /අදාල නැත A31 නමු අංකය (Case n	3 Parties settled 4 Offender unknown 0 Not known / NA umber)
(Road number) A11 මාර්තයේ යෝ එවියය Road / Street nar A12 ආසන්නම,අවම කිම් ක (Nearest, lower I A13 ආසන්නම,අවම කීම ක (Distance from ne	ne. augo (m post) දහ අති දා තො මෙන arest, lower	ආලෝකමත් කිර ඇත 0 දානනේනට නැත A24 ස්ථානයත් ස්වභාවන (Type of location 1 මටර IQ ක් ඇතුලය මංසන්ධියක් දානාවන 2 තහරමංසන්ධිය	lighting 0 Not known 1 Stretch of road, no junction within 10 metres 2 4-leg junction 3 T-junction 4 Y-junction	ඇත 4 වරදකරු කොදනි 0 දැනගන්තට නැත /අඳාල නැත	3 Parties settled 4 Offender unknown 0 Not known / NA umber)
(Road number) A11 මාර්තයේ හෝ විවියර Road / Street nar A12 ආසන්නම,අවම කිම ය (Nearest, Iower I A13 ආසන්තම,අවම කීම ක (Distance from ne km post in metres A14 පුරුකක් අංකය (Node number)	ne. mpost) feD ඇති ආ මත ඔහු arest, lower	ආගමානමහ කර ඇත O දැනතෙනවා නැත A24 ශ්වානයර ශ්වනාවය (Type of location මංගන්ධාන දෙකුලක ගෙන්ධාන දෙකලෙ 3 T- අන මංගන්ධා 4 Y- අන මංගන්ධා	lighting 0 Not known 1 Stretch of road, no junction within 10 metres 2 4-leg junction 3 T-junction 4 Y-junction 5 Roundabout	ඇත 4 පරිදකරු නොදනී 0 දැනතේනව නැත /අදාල නැත A31 නමු අංකය (Case n	3 Parties settled 4 Offender unknown 0 Not known / NA umber)
(Road number) A11 මාරතයේ හෝ එවියය Road / Street nar A12 ආසන්නම,අවම කි.ම (Nearest, lower I A13 ඇතන්නම,අවම කීම ක (Distance from ne km post in metree A14 පුරාගක් අංකග	ne. mpost) feD ඇති ආ මත ඔහු arest, lower		lighting 0 Not known 1) I Stretch of road, no junction within 10 metres 2 4-leg junction 3 T-junction 3 T-junction 5 Roundabout 6 Multiple road	ඇත 4 පරිදකරු නොදනී 0 දැනතේනව නැත /අදාල නැත A31 නමු අංකය (Case n	3 Parties settled     4 Offender unknown     0 Not known / NA     umber)     t)
(Road number)         A11 මාරතයක් යන් විටයක්         Road / Street nar         A12 ආගන්තම, අවම කි.ම         (Nearest, lower i         A13 ආගන්තම, අවම කි.ම         (Distance from ne- km post in metrest         A14 පූරුවක් අංකග (Node number)         A15 මාර්ත කොටයක් අංකග (Link number)	ne. කලව im post) peo ඇති ආ මත ඔහු arest, lower	ආගමකම්ජා කිර ඇත           0 දැනතෙන්නට නැත           A24 ශ්ථානරග් ශ්විතාවග (Type of location           1 මටට 10 ක් අයුලත ගැනතිධාක් ගොමැත           2 තතරමාභාතිධා           3 T - ශූන් ගැනතිධා           4 Y - ශූන් ගැනතිධා           5 වටරමුමක්           6 මටර්ත හොරකට වැඩි           ගැනති කර වැඩි           ගැනති කර වැඩි           7 ලක්දු හමුක පාරකට	lighting 0 Not known 1 Stretch of road, no junction within 10 metres 2 4-leg junction 3 T-junction 4 Y-junction 5 Roundabout 6 Multiple road junction	අත 4 වරදාකරු කොදනි 0 දැනතන්නට නැත /අදාල නැත A31 නමු අංකන (Case n A32 B වාර්තාව (B repor	3 Parties settled     4 Offender unknown     0 Not known / NA     umber)     t)
(Road number)           A11 මාරතයක් යන් විටියා           Road / Street nar           A12 ආසන්නම,අවම කි.ම ශ           (Nearest, Iower I           A13 ආසන්නම,අවම කි.ම ශ           (Distance from ne. km post in metrest)           A14 පුරායක් අංකය (Node number)           A15 මාර්ත යකාටයක් අංකය (Link number)           A16 පුරායක් වා ආමාර කාර්ත	ne.           nage           im post)           geo quâ go êco ôgei           nest, lower           i)           iiiiiiiiiiiiiiiiiiiiiiiiiiiiiiiiiiii	ආගමකමත් කර ඇත 0 දානනේතට නැත A24 ශ්ටානරය් ස්මිතාවය (Type of location 1 මටට 10 ක් අදගුලත ංසන්ධියක් දානමැත 2 තතරමංසන්ධිය 3 T- අන් මංසන්ධිය 4 Y- අන් මංසන්ධිය 5 වෙරදුමක් 6 මාර්ත හතරකට වැනි බෞතක් එක් වන මංසන්ධිය 7 දහළුලේක හෙරකට වැනි	lighting 0 Not known 1 Stretch of road, no junction within 10 metres 2 4-leg junction 3 T-junction 4 Y-junction 5 Roundabout 6 Multiple road junction 7 Entrance, by-road	අත 4 වරදාකරු දනාදනි 0 දැනගත්නට නැත /අදාල නැත A31 තමු ආකෙන (Case n A32 B වාර්තාව (B repor A33 අවාලකරුවන් ගැණන 1 මාරක (Fatal) 2 බාරාක අවාල (Grievous)	3 Parties settled 4 Offender unknown 0 Not known / NA umber) 1 1 1 (Casualties)
(Road number)         A11 මාරතයක් යන් විටයක්         Road / Street nar         A12 ආගන්තම, අවම කි.ම         (Nearest, lower i         A13 ආගන්තම, අවම කි.ම         (Distance from ne- km post in metrest         A14 පූරුවක් අංකග (Node number)         A15 මාර්ත කොටයක් අංකග (Link number)	ne.           nage           im post)           geo quâ go êco ôgei           nest, lower           i)           iiiiiiiiiiiiiiiiiiiiiiiiiiiiiiiiiiii	ආගමකම්ජා කිර ඇත           0 දැනතෙන්නට නැත           A24 ශ්ථානරග් ශ්විතාවග (Type of location           1 මටට 10 ක් අයුලත ගැනතිධාක් ගොමැත           2 තතරමාභාතිධා           3 T - ශූන් ගැනතිධා           4 Y - ශූන් ගැනතිධා           5 වටරමුමක්           6 මටර්ත හොරකට වැඩි           ගැනති කර වැඩි           9 වරාදන්වන හාරකට වැඩි           7 ලැපැද්ගමුක පාරකට	lighting 0 Not known 1 Stretch of road, no junction within 10 metres 2 4-leg junction 3 T-junction 4 Y-junction 5 Roundabout 6 Multiple road junction		3 Parties settled 4 Offender unknown 0 Not known / NA umber) () (Casualties)

# Appendix 3 : Traffic Police Accident Reporting Form

E1 අනතුරට භාජනය වූ දා (Element type)		E15 අනතුර සිදුවීමට පදිය (Pedestrian pre	crash factor	E20 මධ්නතාර පරීකතා (Alcohol tes	
01 කාරය 02 ද්මත්ව කාරය වාහනය 03 ලොරිය	01 Car 02 Dual purpose vehicle	contributing to 1 බහුලොරොත්තු තොමු පදිකගෙකුගේ හැසිරීමක්	accident) 1 Unexpected pedestrian movement	1 මධ්නසාර භාවිතා කර නැ රහා සම්මත පුමාණයට අඩුර 2 හම්මත පුමාණය ඉක්මවා	වත් below legal limit ඇත 2 Over legal limit
04 පාපාදිය 05 යතුරුපාදිය, මෝපෙති 06 බ්රෝද රවය	03 Lorry 04 Cycle 05 Motor cycle,	2 යපයා ඇති පදිකමාරුව තොසළකා හැටීම 3 මධපසාර / මත්කුඩු වල	2 Disobey designated crossing 3 Influenced by		3 Not tested පදිකක අනතුරට වගකිවයුතුද
07 ඇඳ රථය, අටුරේ ඇදහන යන වාහනය 08 ලංගම මහි පුචාහන	Moped 06 Three wheeler 07 Articulated	බලපෑම 4 පැහැදීලිව කොපෙනීම	alcohol / drugs 4 Poor visibility	(Driver/ Ride 1 මේ 2 නත	er/ Pedestrian at fault) 1 Yes 2 No
ඩස්රථය 09 රපාද්ගලික මහි පුවාහන	vehicle, prime mover 08 SLTB bus	9 වෙනත් 0 දැනගන්නට නැත / අදාල නැත	(clothing) 9 Other 0 Not known / NA	0 දැනශන්නට නැත/අඳාල ෂ	
බස්රවය 10 සුරබාපරහාහී මහී පුවාහන බස්රවය	09 Private bus 10 Intercity bus 11 Land vehicle/	E16 අනතුර සිදුවීමට මාර (Road pre cra	්ගරයන් බලපෑ. රහ්තුව		LTY DETAILS )
11 ඉහිමි වාහනය /වැක්ටරය 12 සපතකු ආදාගෙන යන	Tractor 12 Animal drawn	contributing t 1 මතුපිට කඩ පතාල සහිත	o accident)	(Traffic elem රියදුරෙක් හෝ මහිරයක්	ent number)
වාහනයක් හෝ සංපාකු පිටතැති පුද්ගලංගක් 13 පදිකගා 19 වෙතත් 00 දැනගත්නට තැස	vehicle or rider on animal 13 Pedestrian 19 Others 00 Not known	මාර්ත, ලිස්සනහුලු මාර්ත, වතුර වලවල්, මහි කහිති, වනාල පැලුම උති රහා පතත් කහළ කාණු ආවරන ආදිය	surface, slippery	තුවාල වී නම් තුවාලකරු ගමන්නත් වාහනයොහි දැනි අංකය	If a driver or passenger casualty indicats the vehicle's element number in which the casualty traveled.
E5 වාහතරය අගිතිය (Vehicle ownersh		2 කැඩුණු, නිසිපටිදි නඩත්තු තොකරත ලද මාර්ග සලකුණු ශ සංඥ හෝ මාර්ග සලකුණු හෝ	sewer covers etc.	දක්වන්ත පදිකරයක් තුවාල වී නම්	If a pedestrian casualty indicate the element
1 පෞද්ගලික වාහනයක් 2 පෞද්ගලික ආයතනයක	1 Private vehicle 2 Private company	සංඥ, කිසිවක් දක්තට තොමැතිළි 3 නියමත රථ වාහන ෆාලන	road markings or signs	පදිකයාටත් දැනි අංකය දක්වන්න	number for the pedestrian
මාහනයක් 3 රජරය වාහනයක් 4 යංග්ථාවක, ආගපනයක මාහනයක්	own vehicle 3 Government vehicle 4 Semi Government vehicle	සංඥ නොමැතිව මාර්ශයේ වැ කරන අවස්ථා 4 කාලගුණ තත්ත්වයක් 5 දුර්වල ලෙස ආලෝකමත් විවි	<ul> <li>3 Road works</li> <li>without adequate</li> <li>traffic control</li> <li>devices</li> </ul>	C2 උෂ්ඩ නිසි සංලහ ස්වභාවය (Severity act	යට අනුව භූවාලකරුගන් cording to penal code)
5 හමුදා මාතනයක් 6 පොලිස් මාතනයක් 0 දැනගන්නට තැපා	5 Service vehicle 6 Police vehicle 0 Not Known	9	4 Weather conditions 5 Poor street lighting 9 Other	1 මාරක 2 බරපතල තුවාල 3 සුලු තුවාල	1 Fatal 2 Grievous 3 Non grievous
7 විශදුරුලුම/ පැදිකරුලුම/ ක්ලී පුරුෂ භාවය (Driver / Rider / P		E17 අනතුර සිදුවීමට වා (Vehicle pre cr contributing to	ash factor defects	C3 වර්ගය (Category)	
් පුරාෂ 2 යනු ට දානනේකට තැත	1 Male 2 Female 0 Not known	1 හිරිංග 2 ටහර / රෝද 3 ලුක්කානම	1 Brakes 2 Tyres, wheels 3 Steering	1 විශදුරු /පැදිකරු 2 පදිනගා 3 මගිගා / ශතුරු පැදිශක ශ පාපැදිශක පිටුපත ශන්නා	1 Driver / Rider 2 Pedestrian 3 Passenger / pillion rider
E10 Caso, බලපතුරක් වලං (Validity of drivin		<ul> <li>4 ව්දුලි එළි, ලාම්පු</li> <li>5 දුර්වල ශාන්තික තත්ත්වශක්</li> <li>6 වැඩියෙන් බර පැටවු හෝ වැරදි, ලෙස බර පැටවු</li> </ul>	4 Lights, lamps 5 Poor mechanical condition 6 Overloaded or	4 මහිගා / යතුරු පැදියක ප පාපැදියක පිටුපස යන්තා වාහතයගත් වැටීම	rider falling off vehicle
් වාහනය සඳහා වලංගු මලපහුයක් ඇත 2 වාහනය සඳහා වලංගු	1 Valid license for the vehicle 2 Without valid	වාහනයක් 9 වෙනත් .0 දැනගත්නට නැත/අදාල නැත	wrongly loaded vehicle	5 මහිගා බසයකට නැතිම ය බසයෙන් බැසීම 0 දැනගන්නට නැත	or leaving bus 0 Not known
පුහුණුවීරම් බලපතුයක් ඇත	license for the vehicle 3 Learner permit	E18 අනතුරේ බරපතලකම	0 Not known / NA ම හේතුව කරුන	C4	
් ජාතනන්තර බලපතුය	4 Probation license 5 International license	(Crash factor o accident sever	ontributing to	1 පුරුෂ 2 අතු 0 දැනගන්නට නැත	1 Male 2 Female 0 Not known
නැත 13,E14 අනතුර <b>ගිදුවීම</b> ට	0 Not known / NA ඊයදුරායගන් බලපෑ මූලික	1 ගහන ගැටීම 2 කණුවක ගැටීම 3 විශාල ගලක ගැටීම	1 Hitting tree 2 Hitting pole / post 3 Hitting stone or	C6 ආරකාව (Protection)	
ote (Human pre c contributing		4 මාර්ග හැටියක් සමහ ගැටීම 5 බාධකයක හෝ ආරකෂක වැටක ගැටීම	boulder 4 Hitting road island, curb etc.	1 ආරකෘත බදපට පළදා ඇත 2 ආරකෘත බදපට පළදා තත 3 ආරකෘත හිත්වැලුම පළදා	
2 අවදානම / තොහැලකිලිමත් ග පැදවීම	01 Speeding 02 Aggressive / negligent driving 03 Error of judgment	6 සවිවි ඇති වෙනත් වස්තුවක් සමත ගැටීම 7 පෙරලීම 0 දැනගන්නට නැත/අදාල	guard rail	ඇත 4 ආරකෘත හිත්වානුම් පළදා නැත 5 ළමා ආරකෘත ආසනය	3 Helmet, worn 4 Helmet, not worn 5 Child restrain seat used
4 මධනකර / මත්දුවන වල ලපෑම	04 Influenced by alcohol / drugs 05 Fatigue / fall asleep	ລເຫ	7 Rolled over 0 Not known / NA	භාවිතාකර ඇත 0 දැනගන්නට නැහ/අදාල නැ	0 Not known / NA
6 අවධානයෙන් බැහැරපීම මුන් විදුලිය කියා කරවීම,	06 Distracted/ inattentiveness	E19 වෙනත් හේතු (Other factors	and the second se	C7 රෝහල් ගත කිරීම (Hospitalized	)
තතිය ආදී) 7 අයේ පෙනීමේ දුර්වලතා 8 හදිසි රෝහි තත්වයක්	(handling radio, mobile phone, mental stress etc.) 07 Poor eye sight	1 අනතුරක වැළැක්වීමට ගාමෙන් 2 නොතවත්වා පලාගාම 3 පාරේ වැඩ කරමත් සිටීම 4 අනතුරෙන් පසු සිදුවන කලබල	maneuver 2 Hit and run	1 තුවාල සිදුවීම හා අනිම වශගාන් එක් දිනක් හෝ රෝග ගත කිරීම	d Injured and admitted to hospital at least 1 day
රාරැස් 9 වෙනත් 0 ලනගත්නව නැත / අදාල	08 Sudden illness 09 Blinded by another vehicle / sun 19 Others 00 Not known / NA	5 ෆහාරකම්කරන ලද වාහනයක් 0 දැනගන්නට නැහැඥාල නැත	4 Post crash violence 5 Stolen vehicle	2 තුවාල සිදුවීම, නමුත් රෝහලට ඇතුල් කොකිරීම රහා එක් දිනකට අඩු කාලොක් සද රෝහල් ගත කිරීම	

අනතුරට භාජනග වූ වාහනයක් අංකය (TRAFFIC ELEMENT)	COD         Traffic Element No.           Image: Constraint of the second sec	අංක Traffic Element No.
E1 අනතුරව භාජනාන වූ දැ. (Element type) E2 වානපාරේ ලීහාපදීමේ අංකන (Vehicle Registration number) E3 වානතා කිපදුවූ වර්ෂන (Vehicle year of manufacture)		
E2 වාහතරග් ලිගාපදිංච අංකග (Vehicle Registration number) E3 වාහතන හිපදුවු වර්ෂන (Vehicle year of manufacture)		
E3 වාහනග නිපදාවූ වර්ෂය (Vehicle year of manufacture)		
(Age of vehicle)	A CARL AND A	
(Vehicle ownership)		
E6 ගමන් කරන දිශාව (Direction of movement)		
E7 ඊයපූරුනේ / පැදිකරායන් / පදිකතායන් ක්ලි පුරාෂ භාවය (Driver / Rider / Pedestrian sex)		
E8 ඊගපූරාගම / පාදිකරාගම / පාදිකාගාම වහත (Driver / Rider / Pedestrian age)		
E9 රියදුරු බලපනුගේ අංකය (Driving License number)		
E10 Cagod වලංගු භවය (Validity of Driving License)	l en	
E11 Capt. බලපසුන තිබුන් කල වර්ෂන (Year of issue of Driving License)		
E12 ඊගපූරු බලපතුන නිකුත් කල අවස්ථාවේ සිට කාලය ( අවුරුදු ) (Number of years since first issue of driving license)		
E13 අනතුර සිදුවීමට රියදුරාතෙන් බලපෑ පලමු ගහිතුව (Human pre crash factor 1 contributing to accident)		
E14 අනතුර සිදුවීමට ඊසදුරාගන් බලදෑ ගදුවන ශ්රතුව (Human pre crash factor 2 contributing to accident)		
E15 අනතුර සිදුවීමට පදිකාශයක් බලප, ගත්තුව (Pedestrian pre crash factor contributing to accident)		
E16 අනතුර සිදුවීමට මාර්යාගත් බලප, හේතුව (Road pre crash factor contributing to accident)		
E17 අනතර සිදුවීමට වානනයක් බලය. යන්තුව (Vehicle pre crash factor contributing to accident)		
E18 අනතුර බරපතලකමට ගරතුවූ කරයන (Crash factor contributing to accident severity)		
E19 cebod color (Other factors)		
E20 මබනසාර පරිකාව		Press Annual Matter
(Alcohol test) E21 ඊගපූරු / පැදිකරු /පදිකතා අනතුරව වහකිවයුතුද ? (Driver / Rider / Pedestrian at fault ?)		
E22 coordees and mages (For research purpose)	, E	
තුමාලකරු (CASUALTIES) A B	C D E	FG
C1 අනතුරව භාජනය වූ වාහනයේ අංකය (Traffic element number)		
C2 දැන්ඩ නීති ගංගුනාවට අනුව තුවාකොරුයක් ස්වකාවය (Severity according to penal code)		
C3 ebao (Category)		•
C4 යනු පුරුෂ භාවය (Sex)		
C5 Pan (Age)		
C6 ආරකාව (Protection)		
C7 collade and acce (Hospitalized)		

ගැටීරම් සටහන (Collision Sketch) CQÓ North අතිරේක තොරතුරු හෝ අනතුර සිදුවු ආකාරය පිළිබඳ ලුහුඩු සටහනක් (Discription of accident & additional information) ..... \*\*\*\*\*\*\*\*\*\* \*\*\*\*\* ..... විභාග කරන නිළධාටියා විසින් මෙම වාර්තාව සකස් කරන ලදි. නම / අත්සන: This Report has been prepared by the investigating Officer. Name / Signature: .... ස්ථානාධිපති (රථ චාතන) විසින් මෙම චාර්තාව නිවැරදි බව සහතික කරන ලදි. නම / අත්තන This Report is certified to be correct by OIC (traffic). Name / Signature: ...... ්සංකේත ලිපිකරු විසින් සටහන් හා සංකේත රයදීම පරීකෂා කරන ලදී Entring and Coding checked by coding clerk Name / Signature: .. ස්ථානාධිපති (සංඛනාලේඛණ කොට්ඨානය) වසින් සටහන් හා සංකේත යෙළීම පරීකන කරන ලදී Entring and Coding checked by OIC (Statistics Division) Name / Signature: .... H 036008 – 30,000 (2010/11) ගී ලංකා රජයේ මුදුණ දෙපාර්තමෙන්තුව Swc/28.05.2k3